

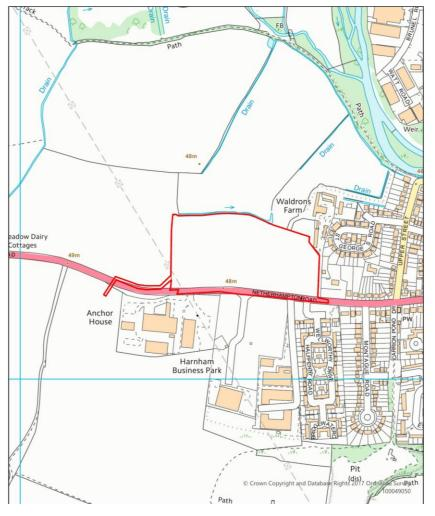
Strategic Planning Committee

5th October 2022

7a) PL/2021/06594 - Land North of Netherhampton Road, Salisbury, Wiltshire

Residential development comprising 106 dwellings including formation of vehicular access and footways, open space, drainage, landscaping and associated works.

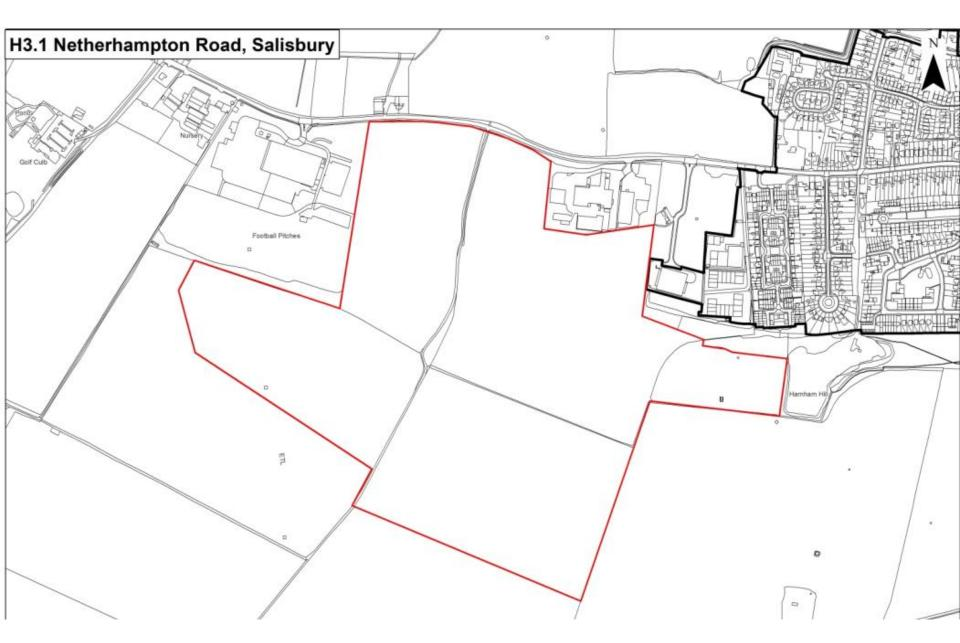
Recommendation: Approve with Conditions





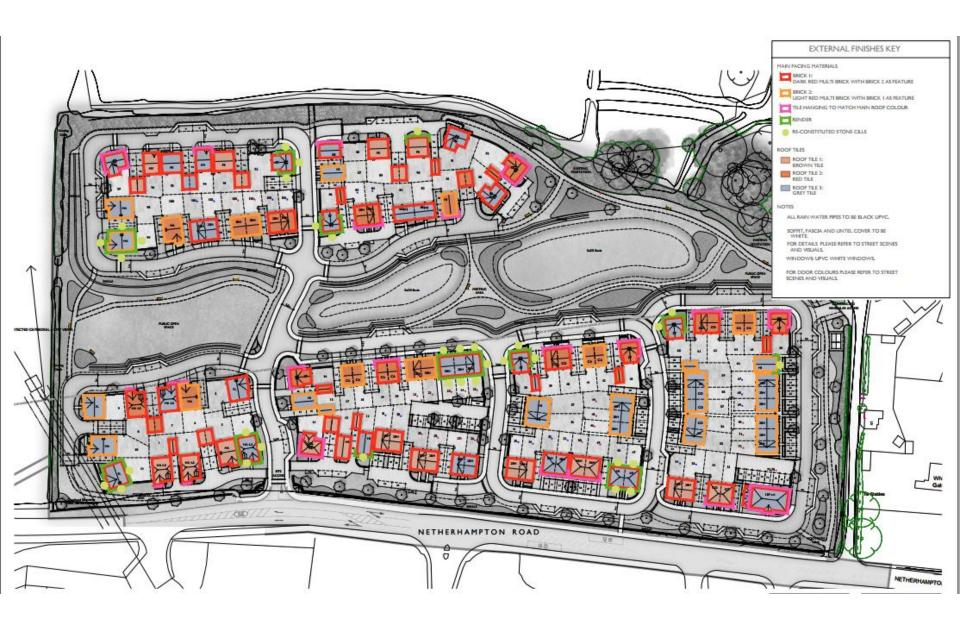
Site Location Plan

Aerial Photography






















































2.85 This view point provides the apparturity to aware a new marker point into the village with development more promited on the Nesterlampton Road.





FIGURE 2.3: DETROTTON



frontage anto Netherhandson Rood, provide the apportunity for better transfor the one-village with an entanged other panel and high quality development.


A creating point at this stage would be considered to enhance connectivity and provide a punctuation within the overall street scene.

The proposed built form will provide a prong gateway point into the village withe policy pretrucing above the digitie.



FIGURE 2.4: MOPOLID WILW







Strategic Planning Committee

5th October 2022